#### **Hudson River PCBs Superfund Site**

# Community Advisory Group Meeting November 30, 2006





## Consent Decree Status and Next Steps

- Court ruled processing facility was "on-site" and approved consent decree November 2
- Quality Assurance Project Plan due December 4
- GE is renegotiating terms of contracts 1 (Facility Site Work Construction) and 2 (Rail Yard Construction); original proposals expired and were "escrowed"
- Award of Contract 1 and 2 by December 29, 2006; workplans including schedules due for EPA review 30 days later
- GE divided Contract 3 into construction (3A) and operation (3B), has rebid the contract and is evaluating bids





## Hudson River Phase 1 Dredge Areas Additional Cultural Resource Evaluations

## **In-River Archaeological Work**

- GE/URS September Report (July 2006 diving)
  - Comments being compiled for submittal to GE
- Follow up diving work done by LCMM (late October 2006 diving)
  - Report due in early January
  - Report will be provided to consulting parties
- Next Steps
  - Eligibility/Mitigation/MOA with GE

Consulting Parties meeting likely in February





## Focus of Recent LCMM Diving Work

Artifact scatter

U-2 (late 18th or 19th century wooden keel boat)

U-10 (barge with pulley)





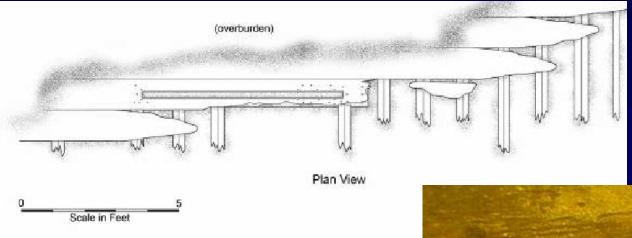
#### **Artifact Collection (Scatter)**

- Gain additional understanding of scatter
- Systematic diving (including area of known 18th century deposits on the shore)
- Artifacts temporarily housed at LCMM facility





LAKE CHAMPLAIN MARITIME MUSEUM Collection: New York Hudson River Acc. #: A2006.14.03	LAKE CHAMPLAIN MARITIME MUSEUM Collection: New York Hudson River Acc. #: A 2006 · 12. · Ob Date: Noy. 14 2.006
Date: Nov. 14 2.006	0 1 2 3 4 5 10 cm
0 1 2 3 4 5 10 cm	



#### **U-2**

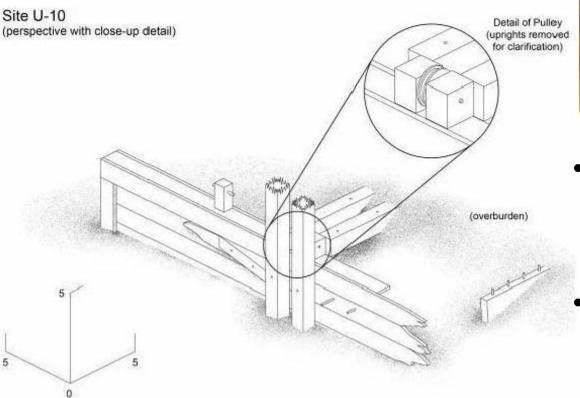
- Advance our understanding of the resource
- Probing
- Hull curvature measurement
- Systematic diving in the area







# U10





- Gather additional information to evaluate vessel function
- Visual examination of features





Scale in Feet

## **EPA November 9 Dispute Decision**

- GE disputed EPA's comments on Phase 1 FDR that required:
  - Incorporation of contingency measures for protection of public water supplies into the Community Health and Safety Plan
  - Restoring pre-dredging bathymetry in near shore areas





# EPA Final Decision Water Supply Contingencies

- EPA will draft decision criteria that trigger contingency measures and will discuss them with GE prior to finalizing
- GE to conduct options analysis and recommend option(s) for providing additional PCB treatment capabilities and/or alternative water
- As needed, EPA and DOH will facilitate discussions between GE and water suppliers including operational and logistical concerns suppliers may have with respect to contingency options to be considered
- Contingency measures required for Phase 2 may be different than those required for Phase 1
- GE required to implement or pay for contingencies



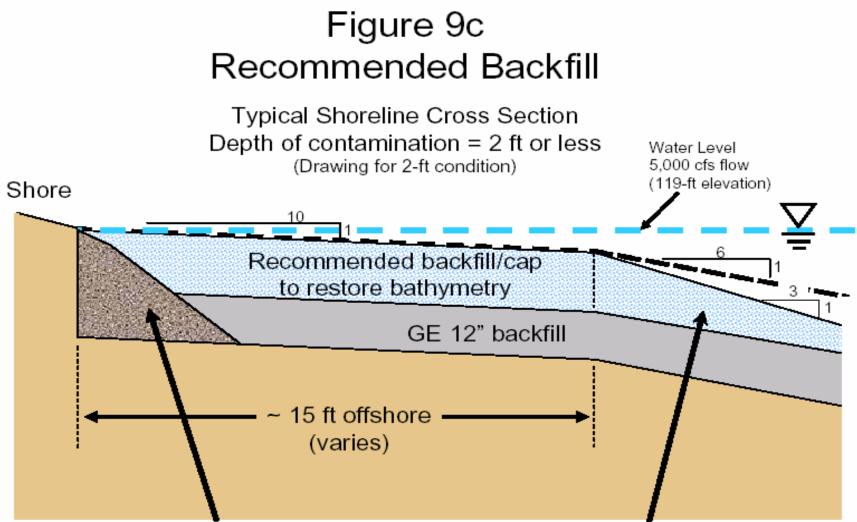


#### EPA Final Decision Restoration of Bathymetry in Near Shore Areas

- GE to place backfill or backfill/cap in a manner that maintains the configuration of the pre-existing shoreline in the backfilled or backfilled/capped areas.
- EPA's final decision also defines those near-shore areas in which GE is required, after dredging, to restore bathymetry.
- FDR to include analysis of materials proposed to be used to maintain and restore those areas.







Bank treatment currently under discussion between EPA and GE, outside of the context of this dispute resolution; materials could include stone, biologs, backfill or a combination of these or other materials, to the extent approved by EPA.

Supporting "wedge" extends outward toward channel at 3:1 slope until upper surface intersects the surface of the 12-in backfill layer, ~6 ft (varies)





# **Contract 5 (Habitat) Update**

- EPA provided formal comments to GE in July
- GE responded to comments in August
- Disputed comments related to backfill specifications, capping in shallow water, inclusion of habitat layer in caps, replacement of submerged aquatic vegetation (SAV), special considerations for Especially Sensitive or Unique Habitats (ESUH), shoreline stabilization measures
- EPA and GE continue to work towards informal resolution of disputed comments
- Discussion also continues on several other less significant comments, as well as criteria for measuring success of habitat replacement program







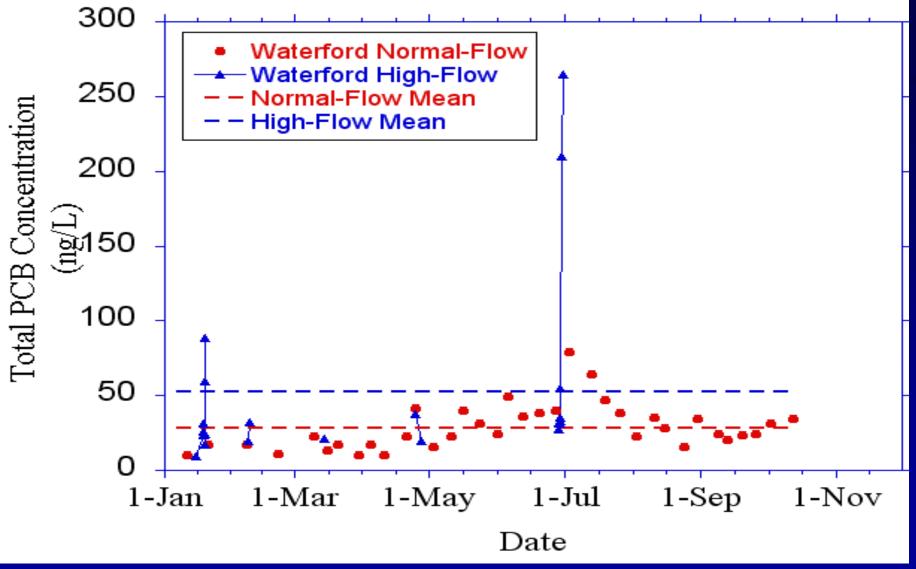
- Phase 2 DAD reviewed; comments to be transmitted to GE within the next month or so
- Phase 2 Intermediate Design due 180 days after Phase 2 DAD is approved
- Habitat delineation and assessment field work continued in 2006
- Engineering design field work (e.g., borings, bathymetry, magnetometer work) continued in 2006
- Terrestrial cultural resource evaluations have begun (site reconnaissance)





#### Hudson River PCB Baseline Water Monitoring

Station	Hudson RM	Frequency
Bakers Falls	197	Yr Round/weekly
Rogers Island	194.2	Yr Round/weekly
Thompson Island	187.5	Mar-Nov/weekly
Schuylerville	181.4	Yr-round/weekly
Stillwater	168.4	May-Nov/weekly
Waterford	156	Yr Round/weekly
		& High Flow
Albany/Troy	145	May-Nov/monthly
Poughkeepsie	75	May-Nov/monthly







# EPA Near Shore Sediment Sampling

- Conducted on November 8 to 13
- Five 1000-ft segments were chosen in Phase 1 areas
- Segments represented a range of shoreline slopes and near shore estimated depth of contamination (DOC)
- A total of 53 cores (approximately 280 samples) were collected
- Samples were analyzed in 6 inch intervals
- Summary of data will be available in March/April





#### **Questions / Comments**



